

Arboricultural Appraisal Report

Impact Assessment & Method Statement to Inform Development

BS5837:2012 Trees in relation to Design, demolition and construction – Recommendations

Land to the Southwest of Leavedale Road,
Penkridge
Staffordshire
ST19 5AT



CLIENT: DLP Planning Ltd

MWA REF: DEV220425-937

MWA CONSULTANT: Mark Bisley BSC Hons

REPORT DATE: 31/07/2022

MWA Arboriculture Ltd Bloxham Mill Business Centre Barford Rd, Bloxham Banbury OX15 4FF

Tel: 0800 6129452

Email: office@mwaarboriculture.co.uk

MWA Arboriculture Ltd Unit 8 Stephenson House Horsley Business Centre Horsley

Newcastle Upon Tyne NE15 ONY



Technical Summary

Proposal summary: construction of a 49.9MW Battery Storage Scheme.

See supervision statement regarding direct supervision of works and monitoring.

Table 1: Summary of Tree works Summary

Troo Morks Summary	Veget	ation Affe	cted by Cat	egory
Tree Works Summary	Cat A	Cat B	Cat C	Cat U
Removal under sound arboricultural management	0	0	0	0
Removal due to development	0	3 part.	0	0
Pruning (Enabling Works)	1	0	0	0

Table 2: Mitigation Requirements Summary

Mitigation Requirements Summary	Veget	ation Affe	cted by Cat	egory
wiitigation requirements Summary	Cat A	Cat B	Cat C	Cat U
Protective Fencing	6	10	6	0
Ground Protection	0	0	0	0
Excavation within RPAs	1	0	2	0
No Dig Installation	0	0	0	0

Table 3: List of Trees Works and Mitigation

Tree Works / Mitigation	Vegetation Affected
Removal	H1 part, H3 part, H6 part
Pruning	Т6
Drotoctive Fencing	T1, T2, T3, T4, T5, T6, T7, T8, T9, T10, T12, T13, T14, T15, T16, TG1,
Protective Fencing	H1, H2, H3, H4, H5, H6
Ground Protection	None
Excavation within RPAs	T6
No Dig Installation	None

Property: Land to SW of Leavedale Road, Our Ref: DEV220425-937



Contents

Appe	ndix 6 – Tree Protection Plan	Error! Bookmark not defined.
Intro	duction	2
1	Scope	2
2	Supporting Documents	3
3	Components of Report	3
Site A	Assessment	4
4	Statutory Controls, Policy and other Constraints	4
5	Tree Survey	4
6	Site Description	5
7	Tree Constraints Plan	Error! Bookmark not defined.
Deve	lopment Appraisal	6
8	Development Proposal	6
9	Arboricultural Impact Assessment	7
Arbo	ricultural Method Statement	9
10	Arboricultural Method Statement (subject to revision if planning	conditions are imposed)9
11	Demolition Phase	Error! Bookmark not defined.
12	Construction Phase	12
13	Sequencing of works & supervision	14
14	Conclusions	15

Appendix 1 – Key Contacts

Appendix 2 - Images

Appendix 3 – Site Monitoring Form

Appendix 4 – Example handout for site operatives when working with RPAs



Introduction

Scope

- 1.1 The scope of this report is limited to an appraisal of the existing trees on (and/or adjoining) the site and identification of the implications of development on retained trees in accordance with our instruction. The assessment is to be made with reference to BS 5837:2012 'Trees in Relation to design, demolition and construction - Recommendations'. The property was visited on 07/06/2022 and this report is based on conditions found on that day.
- 1.2 To prepare clear recommendations supported by relevant plans and data in order to facilitate consideration of the arboricultural implications by the Local Planning Authority (LPA).
- 1.3 To consider the development proposals, identify areas where there are arboricultural issues and to recommend possible solutions.
- 1.4 To consider additional information supplied, to identify arboricultural issues arising from this information and to recommend possible solutions.
- 1.5 No responsibility is assumed by MWA Arboriculture Ltd for legal matters that may arise from this report, and the consultant shall not be required to give testimony or to attend court unless additional contractual arrangements are made.
- 1.6 This report is not a Tree Risk Management Report or a Hazard Analysis Report and its use as such is invalid.
- 1.7 The trees have been assessed from ground level only. Assessment of condition is based on a visual tree assessment (VTA). No detailed inspection of the upper crown has been carried out. No decay detection equipment (destructive or non-destructive) has been used to further assess the condition of the trees, which is beyond the scope of the survey. Any dangerous trees requiring further assessment on safety grounds will be identified.
- Due to the changing nature of trees and other site circumstances this report and any 1.8 recommendations made are limited to a 3-year period. Any alteration to the application site or any development proposals could change the current circumstances and may invalidate this report and any recommendations made. Should this be the case this report will require revision to reflect the development proposals.
- 1.9 A lack of recommended work does not imply that a tree is safe and likewise it should not be implied that a tree will be made safe following the completion of any recommended work.
- 1.10 All measuring instruments were used in accordance with appropriate user guides.
- 1.11 No site investigations to identify underlying soils and geology have been undertaken. This information may have a bearing upon existing and proposed foundations and landscape design. The project engineer is to be consulted regarding impacts from the recommendations contained within this report.

2



- 1.12 Any legal description or information given to MWA Arboriculture Ltd is believed to be accurate.
- 1.13 Where solutions to arboricultural problems are specified which require the usage of a third-party product e.g., no dig roadway construction, no liability is assumed for the performance or suitability of the product and specialist advice as to the suitability or installation of the product should be sought from the manufacturer or other specialist.
- 1.14 No responsibility is assumed by MWA Arboriculture Ltd for legal matters that may arise from this report, and the consultant shall not be required to give testimony or to attend court unless additional contractual arrangements are made.
- 1.15 Any alteration or deletion from this report shall invalidate it as a whole.

2 Supporting Documents

2.1 We have been supplied with .dwg files showing the existing situation and the proposals. Tree locations were plotted from a topographical survey.

3 Components of Report

3.1 This report comprises the following elements:

Site Assessment

- Baseline tree survey of trees that may be impacted by proposals
- Description of the site
- Assessment of existing tree stock
- Tree Survey Schedule (TS)

Development Appraisal

- Description of proposed development
- Arboricultural Impact Assessment

Arboricultural Method Statement

- Arboricultural Method Statement (AMS) preliminary
- Tree Protection Plan (TPP)

3



Site Assessment

Statutory Controls, Policy and other Constraints

- 4.1 We are not aware of any statutory protection (Tree Preservation Order or Conservation Area) relating to trees on or adjacent to the site at the time of writing.
- 4.2 It would not therefore be necessary to inform the Local Planning Authority (LPA) before working on trees within or adjacent to the site.
- 4.3 National planning policy is set out in the revised National Planning Policy Framework (NPPF) July 2021 and trees on this site should be considered against the information contained in Section 15 "Conserving and enhancing the natural environment". Trees can also contribute to historical character and settings and where this is the case Section 16 "Conserving and enhancing the historic environment" would also be relevant.

Tree Survey

- The survey was conducted on 07/06/2022. The weather was warm and bright with scattered 5.1 cloud. A total of 18 individual trees, two tree collections and five hedges were recorded during the survey.
- 5.2 Trees were assessed in accordance with Sections 4.4 and 4.5 of BS 5837:2012. Under this system trees are allocated a retention category based upon their quality and value in the existing context. These are:
 - Category A trees of high quality with long term future potential;
 - Category B trees of moderate quality with medium term future potential;
 - Category C trees of low quality with short term future potential;
 - Category U trees in such a condition that they cannot be realistically be retained as living trees for longer than 10 years.
- 5.3 Category U trees may be upgraded if they have identifiable conservation, heritage or landscape value, but only where this does not compromise safety.
- 5.4 6 trees are assigned category A as individuals largely due to their veteran status. Two tree collections were assigned category A for their landscape contribution.
- 5.5 Five trees and five hedges were assigned category B for their landscape contributions.
- 5.6 All of the remaining surveyed specimens were considered to be worthy category C.
- 5.7 Tree locations were plotted from a topographical survey.



5.8 The survey information is provided in tabular form in the associated document MWA TS 02 survey schedule.

6 Site Description

- 6.1 The site is located to the southwest of Leavedale Road in a largely agricultural area. The site is composed of two arable fields with filed boundary hedgerows and standard trees on the boundaries. The western boundary is the most heavily wooded, having an almost continuous line of trees along its length.
- 6.2 The remaining boundaries have few or no trees, with the hedges forming dense, low-level screens between fields.
- 6.3 The largest field is in the northern part of the site and is largely open in views from other fields to the east, while the smaller, southern filed is bounded by hedges on all sides.

Figure 1: Existing Situation





Development Appraisal

7 Development Proposal

7.1 The proposed development will entail the construction of a 49.9MW Battery Storage Scheme in the southern field, with an access road through the northern field adjacent to the western boundary.

Figure 2: Proposed Situation



6



8 Arboricultural Impact Assessment

- 8.1 This appraisal is made in the context of a potential development. It therefore seeks to identify trees that would form a constraint to development, those trees that would need to be removed, assess impacts from the proposals and define measures to assist in the long-term retention of retained tree stock. The assessment does not consider the requirements of other disciplines such as highways or drainage.
- 8.2 Our assessment of the arboricultural component of the site is presented in the associated documents MWA Tree Survey Schedule MWA TS 02. Our assessment of the proposed scheme is shown in associated plan MWA TPP 01. The assessments consider tree location, ground conditions, likely root morphology, current dimensions, future growth and the proposed setting. The tolerance of the trees to disturbance based on species, age, condition and the presence of surrounding trees and / or built form is also considered.

8.3 **Above ground impacts**:

- 8.4 We have identified the need for partial removals from hedges H1, H3 and H6. T6 will also need to be heavily reduced.
- 8.5 The removal of short lengths of hedge is not expected to have a high arboricultural impact and will not create large gaps that would affect views from the adjacent landscape.
- 8.6 Works to T6 are required to facilitate installation of the new access road and due to impacts on its rooting environment from proposed works. We believe that this tree can be retained and the reduction will not significantly impact views due to the number of closely adjacent, large trees.
- 8.7 Tree works are to be agreed at the pre-start meeting.
- 8.8 The installation of protective fencing and hoarding (T1) will adequately address the threat of direct above ground damage during the development process.

8.9 **Below ground impacts:**

- 8.10 The proposed development (access road) does infringe the root protection areas of retained trees thus requiring the use of manual excavation for installation.
- 8.11 The new access will use an existing gap in the hedge H3, but this does not currently have a proper surface so excavation will be required. T6 is recommended for reduction as works for the new access road will be very close to or just within the root plate of the tree.
- 8.12 The root plate is the area of roots immediately adjacent to the trunk which supplies mechanical support and damage to this area can result in collapse of the tree and crown reduction would reduce forces upon the remaining roots.
- 8.13 T6 is a category A tree and contains a number of important features of arboricultural and ecological interest. Its retention is desirable and crown reduction would assist this while retaining the most important features of the tree.

7



- 8.14 The majority of the area under the proposed development is already subject to significant disturbance in the form of ploughing. This is not likely to have prevented rooting into the fields, but will have forced it deeper than usual. Excavations for shallow founded structures are not therefore likely to affect roots, although heavy loads may compress soils at depth which have not previously suffered in this way.
- 8.15 Alternatively, should an iron pan be present works would not be likely to have any significant effects.
- 8.16 It is possible to mitigate the expected impacts from the access road by use of a cellular confinement system for the road bed which works by spreading loads across the matrix, reducing point pressures and requiring shallower footings than regular construction methods. We are not aware of the construction detail for the road at the time of writing and note that the road is almost entirely outside RPAs so special construction techniques are not strictly required.
- 8.17 Threat from indirect damage and impacts on the rooting environment of retained trees is addressed, where practicable, by erection of protective fencing in accordance with the AMS.
- 8.18 It is important to protect the ground within the RPAs from damage and compaction the as a result of vehicular and pedestrian movements during development and this will involve the installation of temporary ground protection as indicated on the TPP.

8.19 **Tree/hedge removals:**

8.20 Short lengths of H1 and H3 will be removed for the new vehicle access. A short length H6 will be removed to facilitate the conection to the National Grid.

8.21 Other Impacts:

8.22 We currently have no information relating to the provision of services to the new buildings. In order to safeguard retained vegetation we advise that any excavation undertaken within the RPA of retained trees is supervised by a competent arboriculturist and that any root pruning which way be necessary is undertaken in accordance with NJUG10.



Arboricultural Method Statement

- **Arboricultural Method Statement** (subject to revision if planning conditions are imposed)
 - 9.1 Our assessment identifies that the proposed development will require works to be conducted within the RPAs of retained trees based on the current information. Extra care is therefore required to prevent damage to retained trees.
 - 9.2 The following sections provide information relating to the order of implementation and proposed works. This assessment is based upon the plans available at the time of writing. As such the recommendations below may be subject to revision in response to additional information or revisions required to discharge planning conditions.

9.3 **Restrictions to operations within RPAs**

- 9.4 Where development activities occur within the RPAs of retained trees the following shall apply within the RPA:
 - All excavation will be by hand and completed under direct arboricultural supervision of the project arboriculturist, following a written method statement that has first been approved by the local planning authority.
 - No mechanical excavation is to take place within the RPA. In some circumstances it may be permissible under strict arboricultural site supervision and with a site-specific method statement.
 - No lowering of levels for any purpose (except removal of grass sward using hand tools).
 - No storage of plant or materials.
 - No storage or handling of any chemical including cement washings.
 - No vehicular access unless specified when those needed for construction works such as light diggers, mini dumper mini piling machinery shall advance only over ground protection.
 - No substances injurious to tree health, including fuels, oil, bitumen, cement (including cement washings), builders' sand, concrete mixing and other chemicals shall be stored or used within or directly adjacent to the protection area of retained trees.
 - No fire is permitted at any time.

ST19 5AT

 Whacker plates will not be used within the RPAs of retained trees. Non vibrating rollers will be used to compact materials if required. Hand tampers should be avoided as they can also damage roots, but these may be employed if access prevents the use of a roller.



9.5 Care shall be taken when planning site operations in proximity of retained trees to ensure that wide or tall loads, or plant with booms, jibs and counterweights, can operate without coming into contact with retained trees. Such contact can result in serious injury to them and might make their safe retention impossible. Consequently, any transit or traverse of plant in proximity of trees shall be conducted under the supervision of a banksman, to ensure that adequate clearance from trees is at all times maintained.

9.6 **Enabling works**

- 9.7 A pre-commencement meeting will be held to discuss phasing of works and appropriate practices where works are to be conducted within RPAs. This meeting will include the site agent and project arboriculturist.
- 9.8 Tree works detailed in the Tree Protection Plan MWA TPP 01 will be completed before any other activity is conducted on the site.
- 9.9 Fencing will be erected and ground protection installed as shown it the Tree Protection Plan, MWA TPP 01, as far as existing structures will allow. This will conform the full specification shown below, but rubber feet may be used if ground conditions prevent the use of the full bracing. All weather notices will be attached to the barriers stating that no access is permitted to the fenced area; an example is also shown below.

Figure 3: Fencing Specification

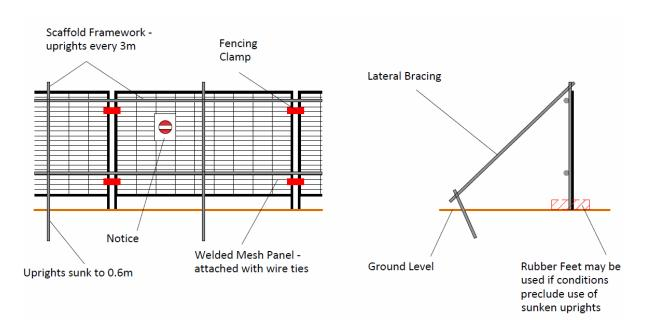




Figure 4: Fencing Warning Sign



- 9.10 A cellular confinement system could be used as the base for the proposed access road to reduce potential compaction and allow for a reduced sub base and therefore shallower excavation depths.
- 9.11 This should be installed according to the manufacturer's specification. Existing vegetation is removed manually within RPAs, and a membrane placed on the existing soil.
- 9.12 The cellular matrix is then placed over the membrane, usually by pinning one end in place and pulling the matrix open across the area to be protected. This can then be trimmed to shape as required and pegged in place. Should it be required edging will be installed at this stage.
- 9.13 The matrix is then filled with angular stone (typically loose-filled with 5-15mm diameter inert no-fines granular fill). A second membrane may be added to prevent contamination of the cells depending on the final wearing course. Plant may be sued to deliver the stone but may not drive over unprotected RPAs. At this stage a temporary wearing course can be applied if the proposed final surface is likely to be damaged by construction traffic.
- 9.14 A diagrammatic cross section of a typical cellular confinement system is shown below:

Figure 5: Cellular Confinement System Schematic

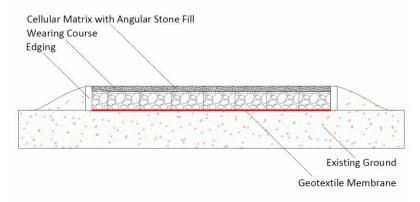




Figure 6: Cellular Confinement System Example



10 Construction Phase

10.1 Protective fencing and other measures shown will be maintained in accordance with agreed plans for the duration of each particular phase / operation or until construction is complete (as applicable). No changes are permitted without consultation with the project arboriculturist and agreement of the Tree Officer.

10.2 Excavations within the RPA

- 10.3 Excavation will be required within the RPA of retained trees which will require the following methodology to be adhered to where shown in MWA TPP 01.
- 10.4 Manual excavation seeks to avoid this damage by exposing roots before severance and cutting them cleanly using appropriate tools when necessary. Exposed root ends are minimised and can be better protected from incidental damage.
- 10.5 Manual excavation will be used as deep as possible subject to ground conditions. Typically, 82% of the roots of broadleaved trees and 70% of conifer roots are found in the top 500mm of soil, with root networks usually decreasing rapidly below this depth. Excavations below 500mm may require trenches to be shuttered to protect operatives from injury if the walls collapse. Shuttering is likely to preclude retention of roots.
- 10.6 Proposed excavation within the RPA will be conducted by hand and under direct arboricultural supervision. Ideally an air spade should be used but this is often not possible in heavy soils when hand tools will be used instead.
- 10.7 A trench will be dug in the positions shown in the MWA tree protection plan. Once exposed roots below 25mm diameter will be severed and the now isolated soil on the far side of the trench may be removed in the usual manner as any roots within this soil would no longer be attached to the tree.



- 10.8 Exposed roots will be severed by the project arboriculturist using secateurs or a hand saw to leave a wound of the lowest cross section possible. Exposed roots / cut faces will be protected by damp hessian until re-covered. Protective materials will be removed and backfilling completed as soon as possible once operations are complete. Plastic sheeting will be used to prevent contamination by cement if this is required for adjacent construction.
- 10.9 If roots over 25mm are found the arboriculturist will determine if these may be severed in consultation with the Tree Officer.

10.10 Installation of Services (underground and above ground services)

- 10.11 Since trenching for the installation of underground services severs any roots present and may change the local soil hydrology in a way that adversely affects the health of the tree, in the event of works being required, particular care will be taken in the routeing and methods of installation of all underground services.
- 10.12 If required, the project arboriculturist will discuss the routing of underground services as soon as the requirement is identified. Guidance offered in NJUG will act as reference for working methods.
- 10.13 Extra precautions will be taken if it is necessary to use concrete near to or within the RPAs of retained trees. This is necessary to prevent potential soil contamination in areas where roots are likely to be present either directly (spillage) or leaching. These include:
 - Holes will be excavated by hand;
 - An impermeable membrane will be used to line the hole to protect surrounding soil before pouring concrete;
 - No concrete is to be mixed within an RPA;
 - Excess/spilt concrete will be removed upon completion of works.

10.14 Additional precautions outside the exclusion zone

- 10.15 Planning of site operations will take sufficient account of wide loads, tall loads and plant with booms, jibs and counterweights (including drilling rigs), in order that they can operate without coming into contact with retained trees.
- 10.16 Such contact can result in serious damage to the trees and might make their safe retention impossible. Consequently, any transit or traverse of plant in proximity to trees will be conducted under the supervision of a banks man, to ensure that adequate clearance from trees is maintained at all times. Access facilitation pruning will be undertaken where necessary to maintain this clearance. NOTE: In some instances LPA consent for pruning may be required.
- 10.17 Fires are prohibited due to the likely proximity of retained vegetation. NOTE: Local environmental health authorities might also have specific restrictions relating to fires.



10.18 Any materials whose accidental spillage would cause damage to a tree will be stored and handled well away from the outer edge of its RPA. It is essential that allowance will be made for the slope of the ground so that damaging materials such as concrete washings, mortar or diesel oil cannot run towards trees.

11 Sequencing of works & supervision

- 11.1 Phase 1a Pre start relevant stakeholders to be made are of AMS and sequencing of works. These include:
 - Site Manager (TBC)
 - Arboriculturist (M Bisley MWA Arboriculture Ltd)
 - LPA tree officer
 - Engineer
 - Appointed tree works contractor
- 11.2 The agenda of this meeting will cover installation of tree protection mitigation, operating rules, scope of tree works, phasing and landscape operations if information available.
- 11.3 Phase 1b Enabling works prior to practical start to be inspected by arboriculturist to include:
 - Tree works as per MWA TPP
 - Protective fencing as per AMS
 - Trouble shooting
- 11.4 Phase 2 Construction phase monitoring visit(s)
 - Position and Specification of Fencing to be assessed (unscheduled visits)
 - Assessment for unauthorised encroachment in exclusion zones (unscheduled visits)
 - Supervision of works (if required)
 - Trouble shooting with site manager
- 11.5 Phase 3 Practical completion and Landscaping (hard and soft)
 - Arboriculturist to meet with site manager
 - Final monitoring report to be completed
- 11.6 SUPERVISION VISITS WILL BE RECORDED USING MWA SITE MONITORING FORM TO BE ACCOMPANIED BY PHOTOGRAPHS. THIS INFORMATION CAN BE MADE AVAILABLE TO THE LPA UPON THEIR REQUEST.



12 Conclusions

- 12.1 There are trees adjacent to the site which fall within the constraints of BS 5837:2012.
- 12.2 A total of 18 individual trees, two tree collections and five hedges were recorded during the survey. Three hedges will need to be partially removed to facilitate the development, with one tree crown reduced.
- 12.3 Provided that development works take place in accordance with the method statements specified in this report, the works will not be detrimental to the retained trees.
- 12.4 All technical issues relating to arboriculture should be addressed to MWA Arboriculture Ltd in the first instance. MWA Arboriculture Ltd will liaise between the Local Planning Authority and any interested parties.
- 12.5 It is suggested that the development proceeds in accordance with the above recommendations with the use of condition(s) to ensure the appropriate methods of working are agreed and any necessary site supervision/enabling works are correctly sequenced prior to the commencement of construction work.




Appendix 1 – Key Contacts

Position	Organisation	Name	Contact Info
Project Arborist	MWA Arboriculture Ltd	Mark Bisley	0191 432 9560 office@mwaarboriculture.co.uk
LPA Tree Officer	South Staffordshire Council	ТВС	ТВС
Site Manager	ТВС	ТВС	ТВС

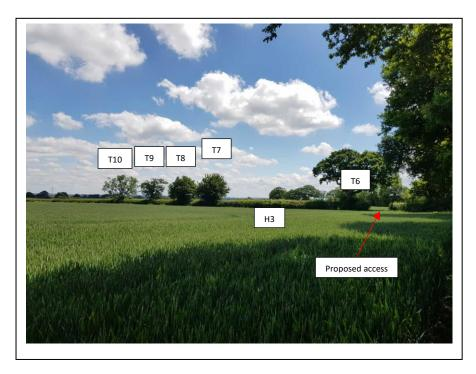
Property: Land to SW of Leavedale Road, Our Ref: DEV220425-937



Appendix 2 – Images



View of T1 at northwest corner of site




View of H3 from location of proposed access road





View of proposed facility location from north



View of proposed facility location from south



Appendix 3 – Site Monitoring Form

Site Address			
MWA Consultant			
Date of visit			
Also In attendance			
	Pu	rpose of Visit	
Monitoring	Supervision	Spot-Check	Meeting
		bservations	
	As per AMS/TPP?	Breach?	S Manager aware?
Protective Fencing			
Ground protection			
Signage			
Storage			
Access/egress			
Tree Works			
Underground services			
Underground services		Comments	

Property: Land to SW of Leavedale Road, Our Ref: DEV220425-937



Appendix 4 – Example handout for site operatives when working with RPAs



Precautions When Working Close to Trees



The following points are designed to prevent damage to both the visible and below ground parts of the tree. Failure to work in line with the points set out below is likely to result in damage to trees and may result in action by the Local Planning Authority such as a stop notice or prosecution.

- Works stipulated in the approved Tree Protection Plan and Arboricultural Report will be completed before other works on the site begin. No other tree pruning is permitted without written permission from the Project Arboriculturist.
- If required Protective Fencing is to be installed in accordance with the approved Tree Protection Plan before the start of any construction activities, including demolition or placing of site offices.
- Protective Fencing will remain in place until the end of the build unless approval for its removal is provided in writing by the Project Arboriculturist.
- If required **Ground Protection** is to be installed in accordance with the approved Tree Protection
 Plan before the start of any construction activities, including demolition or placing of site offices.
- Ground Protection will remain in place until the end of the build unless approval for its removal is provided in writing by the Project Arboriculturist.
- Excavations within the Root Protection Areas of retained trees (RPAs) must be conducted in strict
 accordance with the AMS and in accordance with site specific briefing provided by the Project
 Arboriculturist.
- Only those underground services shown in the approved plans will be routed through the RPA of retained trees without consultation with the Project Arboriculturist. (See above regarding excavation within RPAs.)
- No storage of chemicals or other materials is allowed within the RPA of retained trees irrespective
 of ground protection. Materials should not be stored uphill of retained trees or their RPAs.
- No mixing of concrete or other potentially toxic materials is permitted within the RPAs of retained trees.
- No fires are permitted within RPAs or close to retained trees, irrespective of local Council policy.
- o **Banksman** will be used whenever plant is operating close to retained trees.
- No plant may operate within the RPA of retained trees without appropriate ground protection in place.
- Details for the **Project Arboriculturist** may be obtained from the Site Agent.

Property: Land to SW of Leavedale Road, Our Ref: DEV220425-937